CHINA

Legend

GCA

Number of IDPs

IDPs with

Need Coverage Per Township

Sanitation

State Capital

Projection/Datum: Geographic/

Data Sources : UNICEF-WASH

Place names - Ministry of Home

Town

Map ID: MIMU1081v16 Creation Date: 8 May 2015.A4

Base Map - MIMU

Boundaries - WFP/MIMU

Map produced by MIMU.

Email: info.mimu@undp.org

Website: www.themimu.info

WGS84

Hygiene

O 500 - 1000 1001 - 200

2001 - 400

4001 - 710

366

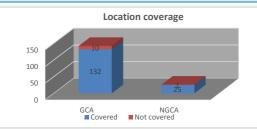
KACHIN Nawngmu

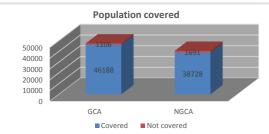
No Actor Machanbaw

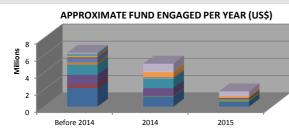


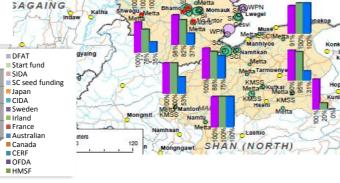
HIGHLIGHT OF THE MONTH

- > One week joint WASH assessment carried out in 20 camps out of the total of 22 existing in Hpakant by the WASH cluster and Shalom with the participation of Township DRD staff
- > WASH cluster participate to cross line missions in Mai Ja yang, Chipwi, Panwa and La Na zup / Bum Tsi pa areas. Distribute of Hygiene kits to IDPs living in 5 IDPs locations to cover gaps
- > Meetings focusing on desludging issues has been conducted in both Myitkyina and Yangon followed by a joint field visit in North of Myitkyina.
- > Production of a desludging assessment report by one WASH focal agency of Bhamo
- > Two technical working groups organized in Bhamo about Househole

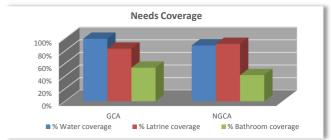


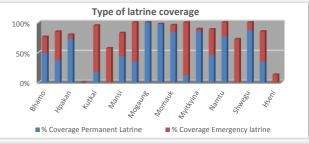


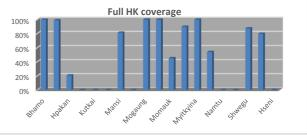


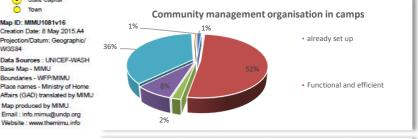


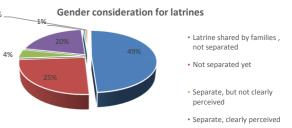
INDIA











Limitation of analysis:

- Some location remain undocumented due to
- Wash in school for surrounding camp location under evaluation
- Good Water access reported do not report enough closely about safe drinking water remaina low
- Target 20,000 small scale emergency



HRP target population: 119,500 Receive Wash services: 84,977



99 500 Water 100% covered: 78,018



71,404

