

## **MYANMAR EMERGENCY OVERVIEW MAP**

People who are estimated to be displaced

regions in Thailand (as of 03 JAN 2022).

by conflict in SE Myanmar and neighbouring

Number of people displaced in South East since Feb 2021 and remain displaced

## AS OF 03 JAN 2022

## **WEEKLY HIGHLIGHTS**

In the South-East, 21,300 people were displaced from the Lay Kay Kaw area of Myawaddy Township, Kayin State following Tatmadaw airstrikes and clashes between security forces and a combined force of the Karen National Union (KNU) and People's Defence Force (PDF).

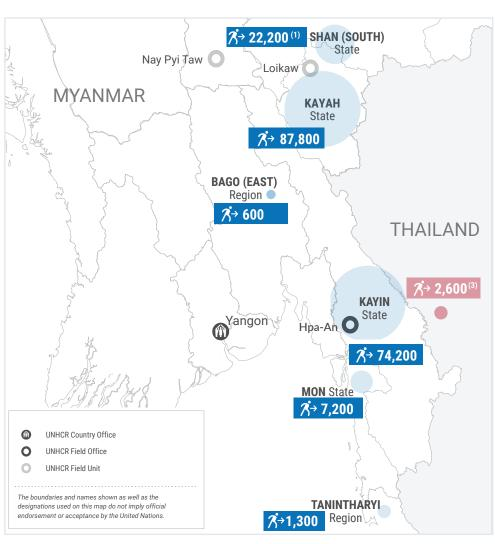
721 people in neighbouring Kawkareik Township were displaced to Kawkareik town due to indiscriminative Tatmadaw shelling. In Kayah State, 390 people moved from Demoso town to Daw Paw Khu in Demoso township due to secondary displacement.

In addition, 832 IDPs have returned from Moe Bye Village Tract, Pekon township. No armed clashes have taken place in Moe Bye Village Tract since the first week of December 2021.

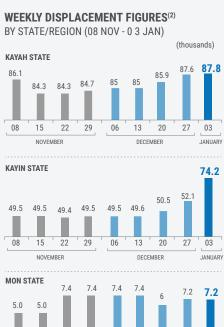


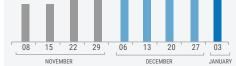






(1) Displaced by armed conflict in neighboring Kayah State. (2) Numbers are rounded to the nearest hundred. (3) Estimates by The Tak Provincial Border Command Centre (TPBCC))





SHAN STATE (SOUTH) 22.2 22.2 22.2 22.2 22.9 22.7 21.7 20.8 08 15 22 29 06 13 20 27 NOVEMBER DECEMBER

