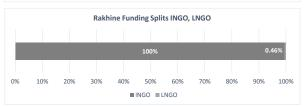


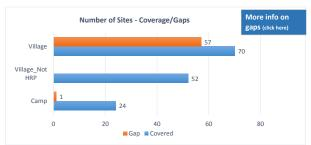
Gap in active camps / Township		Total population		% Water Gap	% nitation Gap	% lygiene Gap
Kyaukpyu	OXFAM	977		0%	0%	100%
Kyauktaw	MA_UK	581		0%	55%	100%
Myebon	RI	2,835		0%	0%	0%
Pauktaw	DRC, SCI, SI	22,088		36%	28%	20%
Sittwe	CDN, DRC, OXFAM, SI, MA_UK	96,508	•	6%	12%	25%
Total	(in active camps)	122,989		12%	16%	29%

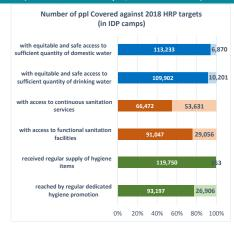
Gap in active villages/ Township		Total population	% Water Gap		% Sanitation Gap	% Hygiene Gap
Buthidaung	MHDO	7,015	59%		97%	17%
Kyauktaw	CDN, MA_UK	4,938	100%		64%	100%
Maungdaw	Malteser, MHDO	8,977	75%		96%	29%
Myebon	RI	217	0%		0%	0%
Pauktaw	SCI, SI	8,949	28%		65%	100%
Rathedaung	MHDO	7,185	22%		73%	100%
Sittwe	CDN, MA_UK, OXFAM, SCI, SI	29,507	15%		68%	96%
Grand Total	(in active villages)	66,788	39%	C	76%	76%

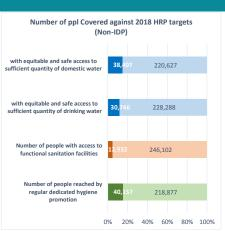


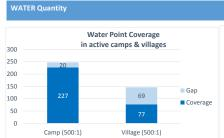


DONORS: BMZ, DRC internal, ECHO, German Humanitarain Assistance (AA), GIZ, HARP, HIF, LIFT, MdP, MHF, OFDA, Ole Kirk's Foundation, SDC, UNICEF, USA, USA (OFDA)



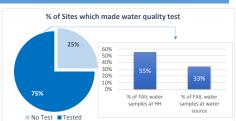






in active camps # in villages (6:1)

(20:1) ■ Latrines not handed over ■ Latrines handed over



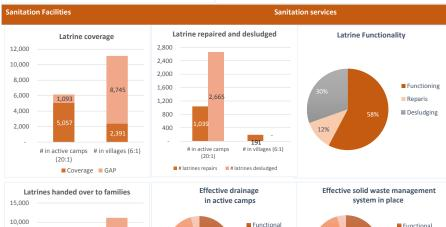
13% 4

■ NA

■ Not_Functional

■ Not_inPlace

WATER Quality





Not_Functional

■ Not inPlace

