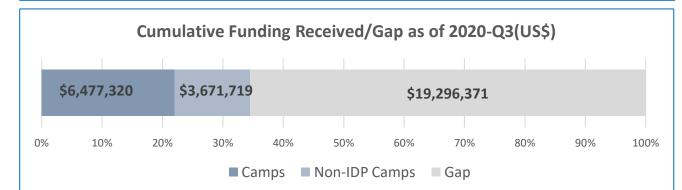
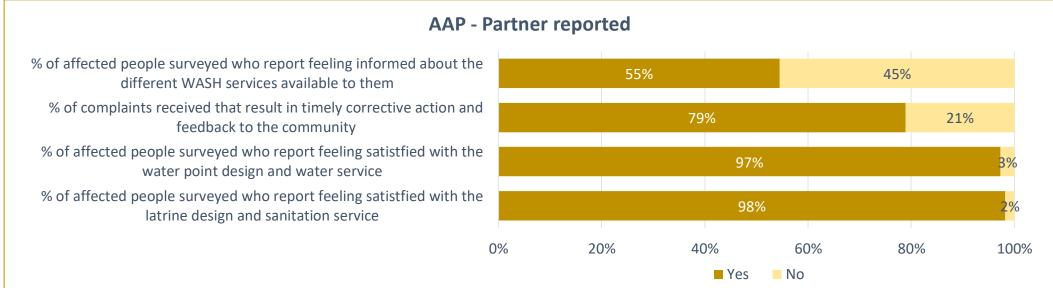
## RAKHINE STATE - IDP sites (2020 - Qtr 3 - 4W Analysis, as of 30 September 2020)

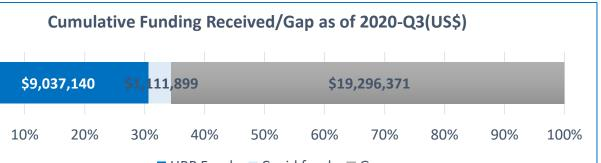
**Accountability to Affected Population** 

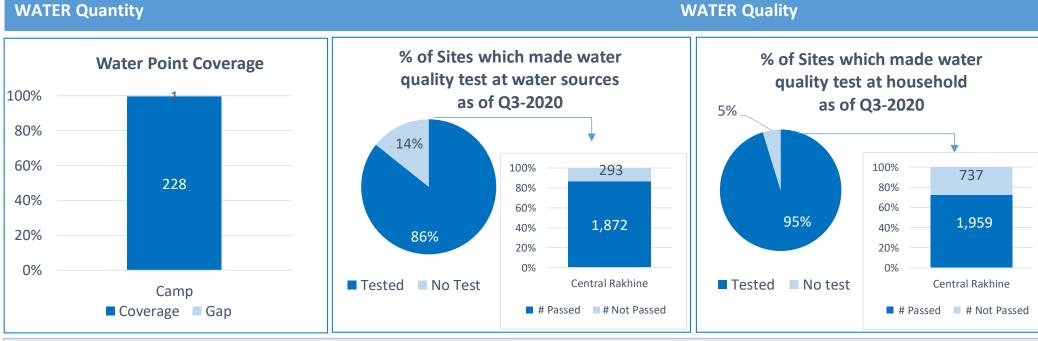
### Number of ppl Covered against 2020 HRP targets benefitting from safe/improved drinking water, 139,183 ,002 meeting demand for domestic purposes, at... benefitting from a functional excreta disposal 122,409 25,776 system, reducing safety/public... (+9,545)benefitting from timely/adequate/tailored 157,730 personal hygiene items and receiving... Number of vulnerable people that are consulted, **6,9**96 46,550 and their concerns are addressed, through... Number of women, men, girls and boys accessing 15,843 16,200 WASH services in temporary health facilities... 20% 40% 60% 80% 100% 0%

No WASH cluster team field visits in Q3 due to covid-19











70%

60%

80%

90%

0%

0%

10%

20%

30%

40%

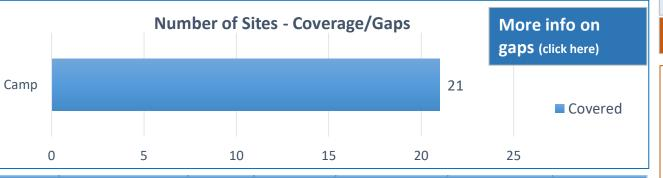


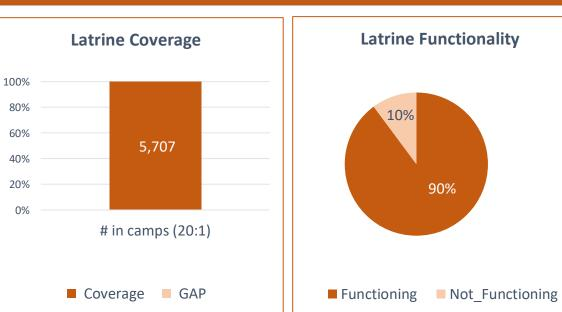
DONORS: AA, ADH, BHA-USAID, BMZ, CDC, DFID/HARP, ECHO, FFO, GAC, GHA (AA), GIZ, IR Mauritius, IR UK, IR USA, MA HQ, MA-UK HQ, MHF, OFDA, SIDA, UASID/Japan-fund, ZOA, UNICEF, HARP-F

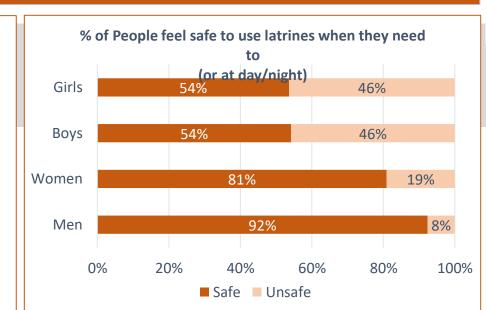
50%

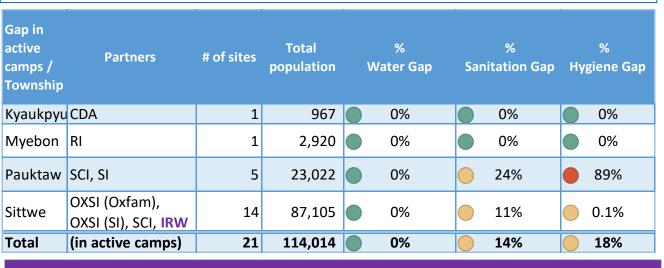
■INGO ■LNGO ■GOV ■INGO/LNGO ■UN

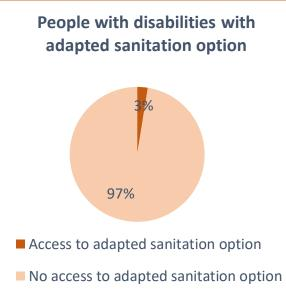


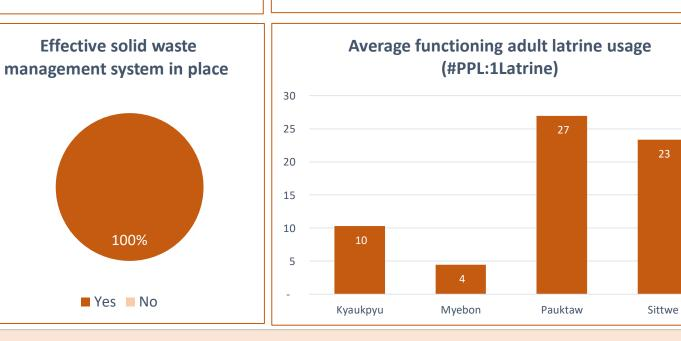


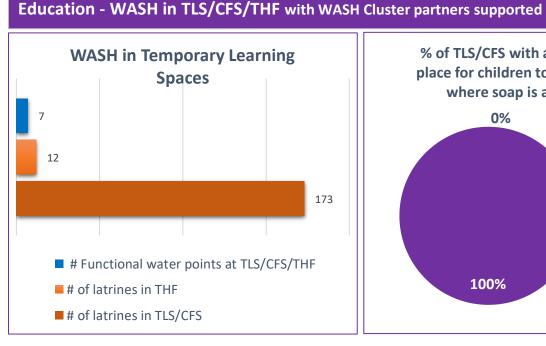


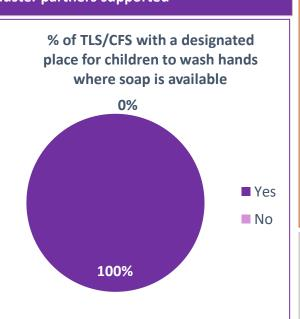






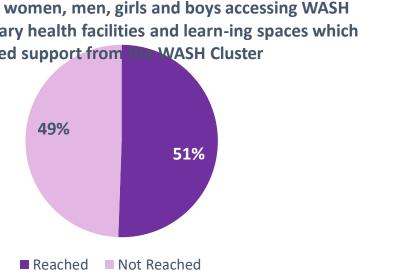




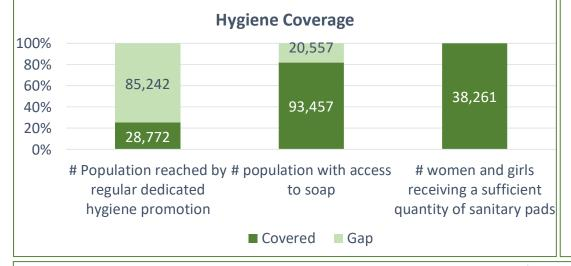


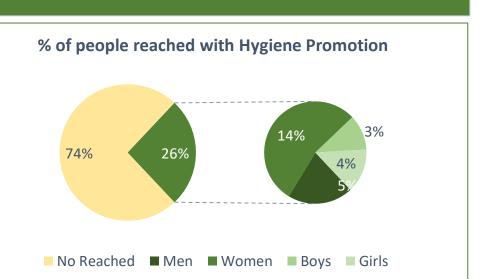
- 1. Total 4,805 m3 of fecal sludge removed from the camps
- 2. overall average 33 % of Open Defecation within 15ft of latrines
- 3. 207 Number of functioning children latrine reported



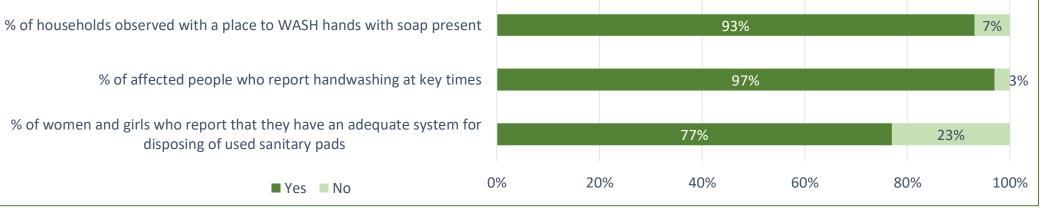


## Hygiene Items





- 1. Total 486 camp paid staff (skilled & unskilled)
- 2. 245 men and 120 women in camp WASH committee
- 3. Camp closure indicators are included but limited data was reported in this quarter
- 4. regular hygiene promotion sessions are decreased to adopt social distancing and to avoid crowded people in the camps as part of covid-19 prevention but covid-19 hygiene awareness with loud speackers are continuing.



# WASH Cluster 2020 Q3\_4 W , RAKHINE STATE (as of 30 September 2020) MRAUK-U PONNAGYUN **MINBYA** PAUKTAW OXSI (OXFAM) **ANN** Thae Chaung Basare 6 Kyein Ni Pyin Nget Chaung 2 **MYEBON** Nget Chaung 1 Sin Tet Maw R Taung Paw Bay of Bengal OXSI (OXFAM) SCI Phwe Yar Kone (Say Tha Mar Gyi) QXSI (OXFAM) Ohn Taw Chay Say Tha Mar Gyi OXSI (OXFAM), IRW Ohn Taw Gyi (North) SCI, IRW OXSI (OXFAM) Maw Ti Ngar OXSI (OXFAM) Khaung Doke Khar 1 OXSI (OXFAM) Khaung Doke Khar 1 OXSI (OXFAM) COXFAM SITTIWE OXSI (SI) OXSI (SI) COXFAM OXFAM OXSI (SI) COXFAM OXFAM OXSI (SI), IRW Dar Pai OXSI (SI) Thae Chaung OXSI (SI) Basare **KYAUKPYU** Legend WASH Camp Coverage Township Roads Rivers/Ocean Township Boundary RAMREE State/Region boundary Disclaimer: The boundaries and names shown and the designations used on this map do not imply official endorsement or acceptance by the United Nations.